

Board of Adjustment Staff Report

Meeting Date: March 4, 2021

Agenda Item: 8

VARIANCE CASE NUMBER:		WPVAR20-0008 (Rushing)		
BRIEF SUMMARY OF REQUEST:		Request to modify front yard setbacks		
STAFF PLANNER: Planner's Name: Phone Number: E-mail:		Dan Cahalane 775.328.3628 dcahalane@washoecounty.us		
	<u>N</u> nearing, and discussion y the front yard setback			

1ft. Applicant: **GilanFarr Architecture** Property Owner: Heath and Amanda Rushing Location: 27 Somers Loop, Crystal Subject Parcel Bay APN: 123-031-04 Parcel Size: 0.102 acres (4,443.12sf) Master Plan: Suburban Residential Low Density Suburban Regulatory Zone: Area Plan: Tahoe Citizen Advisory Board: Incline Village/Crystal Bav Development Code: Authorized in Article 804 Commission District: 1 – Commissioner Hill Miles 0 0.1 0.2 0.3 0.4

STAFF RECOMMENDATION

APPROVE

APPROVE WITH CONDITIONS

DENY

POSSIBLE MOTION

I move that, after giving reasoned consideration to the information contained in the staff report and information received during the public hearing, the Washoe County Board of Adjustment **deny** Variance Case Number WPVAR20-0008 for Heath and Amanda Rushing, having been unable to make all five required findings in accordance with Washoe County Development Code Section 110.804.25:

(Motion with Findings on Page 11)

Staff Report Contents

Variance Definition	3
Site Plan	4
Elevations – Main Residence	5
Elevations – Guest House	6
Project Background/Evaluation	6
Incline Village/Crystal Bay Citizen Advisory Board (IVCAB)	9
Reviewing Agencies	9
Recommendation	10
Motion	10
Appeal Process	11

Exhibits Contents

Washoe County Engineering Memo	Exhibit A
Washoe County Building Memo	Exhibit B
Public Notice	Exhibit C
Project Application	Exhibit D

Variance Definition

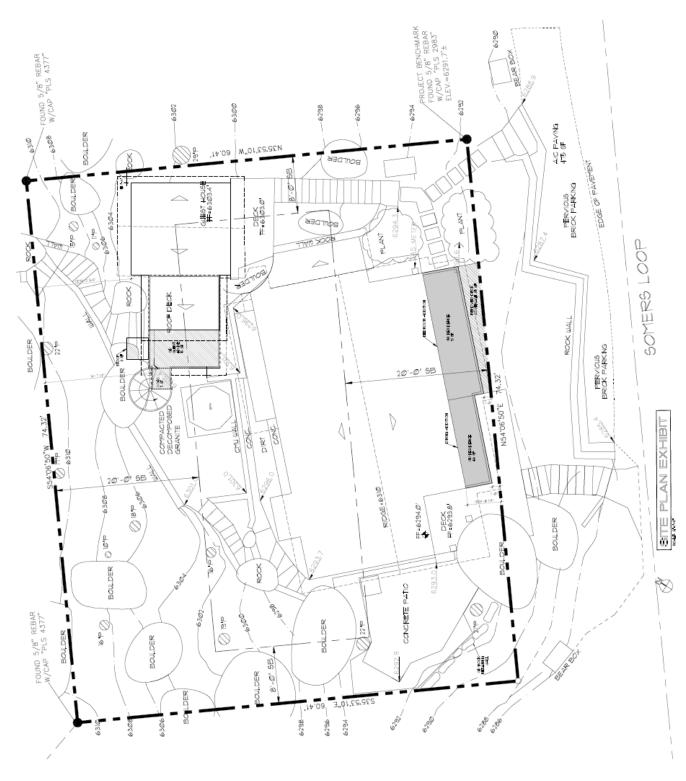
The purpose of a variance is to provide a means of altering the requirements in specific instances where the strict application of those requirements would deprive a property of privileges enjoyed by other properties with the identical regulatory zone because of special features or constraints unique to the property involved; and to provide for a procedure whereby such alterations might be permitted by further restricting or conditioning the project so as to mitigate or eliminate possible adverse impacts. If the Board of Adjustment grants an approval of the variance, that approval is subject to conditions of approval. Conditions of approval are requirements that need to be completed during different stages of the proposed project. Those stages are typically:

- Prior to permit issuance (i.e., a grading permit, a building permit, etc.).
- Prior to obtaining a final inspection and/or a certificate of occupancy on a structure.
- Prior to the issuance of a business license or other permits/licenses.
- Some conditions of approval are referred to as "Operational Conditions." These conditions must be continually complied with for the life of the business or project.

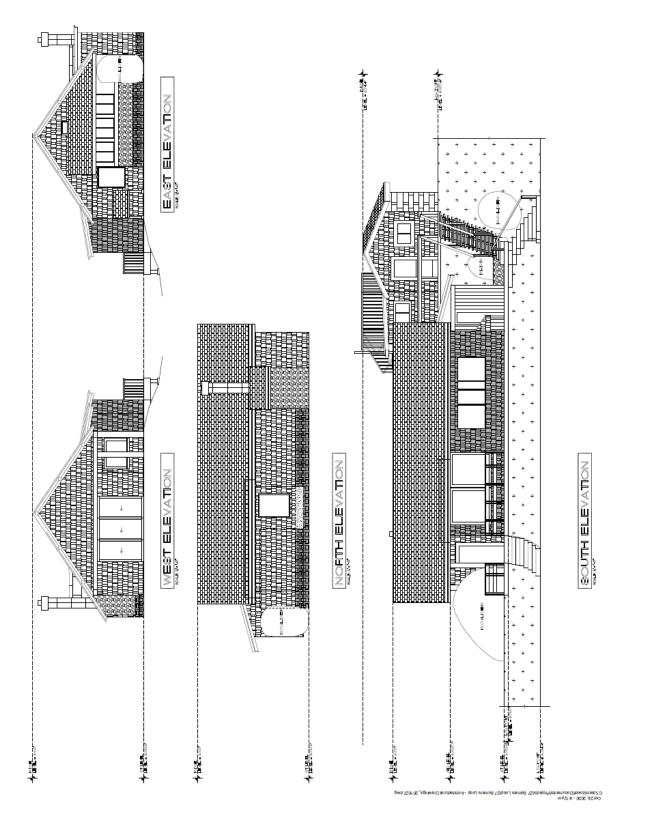
The conditions of approval for Variance Case Number WPVAR20-0008 are attached to this staff report and if granted approval, will be included with the action order.

The applicant is seeking variance on the front yard setback requirements. The Board of Adjustment will be ruling on this request.

Variance RequestedRelevant CodeReduction of front yard setback from 15ft to 1ftWCC Table 110.406.05.1 - Setbacks



Site Plan



Elevations – Main Residence



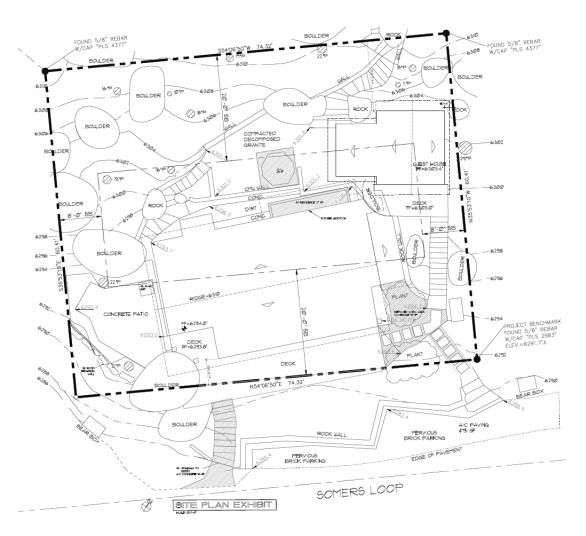
Elevations – Guest House

Project Background/Evaluation

The subject parcel contains a single story 846sf residence built in 1936 and a 223sf guest house constructed in 1946. The parcel has a regulatory zone of Low Density Suburban. The existing main residence is approximately 4ft 8in from the front property line and the existing guest house is approximately 1ft 8in from the side property line. The structures both predate the existing development code and current setback regulations and are legal non-conforming structures. The lot is also significantly smaller than the 35,000sf minimum lot size for Low Density Suburban.

The property owners, Heath and Amanda Rushing, purchased the subject parcel on December 31, 2019. They first submitted a variance application on December 9, 2020. The application originally showed a 37sf expansion on the north side of the main residence. Staff determined that this was outside of the required setbacks and therefore did not require a variance and initiated the refund process within the 3-day review period. This set of plans was submitted for review under WBLD20-104356 (approved pending issuance).

Original Site Plan



The applicant determined that they submitted the wrong set of plans for the variance and resubmitted their application for a 137sf expansion within the front yard setback and a 51sf guest house expansion (which are both within the setback envelope) for the January 8, 2021 intake cycle.

Construction within the front yard setback requires an approved variance to modify the front and rear setbacks. Staff determined that the 51sf guest house did not impact the rear setback requirements (though it does not meet expansion limitations for legal non-conforming structures). Prior to resubmittal, staff provided the applicant with a detailed outline of the code requirements for a variance and the likely denial analysis of the application.

Article 406 – Building Placement Standards

<u>Staff Comment:</u> The subject parcel is 0.102 acres (4,459.2sf), measuring 60ft deep and 74.32ft wide. The regulatory zone is Low Density Suburban (LDS), which has a minimum lot size of 35,000sf. Per WCC table 110.406.05.1, the front and rear setbacks for LDS parcels are 30ft. These front and rear yard setbacks would eliminate any buildable area on the parcel.

However, this parcel is a legal non-conforming parcel for LDS zoning as it is smaller than the 35,000sf minimum lot size outlined in WCC table 110.406.05.1. In accordance with WCC 110.406.05:

"If a lot does not meet the minimum lot size for the regulatory zoning for the lot, the yard requirements and setback dimensions **shall be based on the lot size for the next densest regulatory zone** for which the lot does meet minimum size for lots in that zone." The next densest regulatory zone for which this lot meets the minimum size is Low Density Urban (LDU), with a minimum lot size of 3,700sf. The below table outlines the differences between LDS and LDU setback requirements and buildable area for the subject parcel:

Zoning	Min. Lot Size	Project Lot	Front Setback	Side Setback	Rear Setback	Buildable Area
LDS	35,000sf	4,443.12sf	30	12	30	0 sf
LDU	3,700sf	4,443.12sf	15	5	10	2,251.2sf

A strict application of code provides the applicant with 2,251.2sf of legal buildable area in which to expand their home while maintaining their required setbacks. Therefore, staff believes that building within the front yard setback is a self-imposed hardship.

Article 804 – Variances

<u>Staff Comment</u>: Variances have some of the strictest legal requirements to allow staff to make a recommendation of approval. The Board must be able to make <u>all</u> five of the findings outlined in WCC.110.804.25. Staff is unable to make the finding a) Special Circumstances and finding c) no special privileges as outlined below.

<u>Special Circumstances</u> – Special Circumstances can be broken down into one of three types of special circumstances – exceptional narrowness, shallowness, or shape of the property; exceptional topographic conditions; or other extraordinary or exceptional situation.

- 1. <u>Shape of property</u> Staff outlined that there are not special circumstances precluding the applicant from building elsewhere on their property due to the shape of the parcel in the discussion of Article 406, above. The applicant has 2,251.2sf of area in which to build that is within the setbacks required under WCC 110.406.05.
- 2. <u>Topographic Conditions</u> The proposed parcel contains slopes that range from 4:1 to 3:1 slopes. There is an argument that there are exceptional topographic circumstances as these slopes are greater than 15%. However, this parcel is identified as most suitable for development according to the Tahoe Area Plan Suitability Map which identifies slopes greater than 15% and slopes greater than 30%. Staff believes that this parcel is indeed buildable regardless of the slopes given that the parcel already contains a single-family residence (864sf) and guest house (223sf). Further, the applicant is proposing a 37sf expansion within the buildable area under WBLD20-104356 and 51sf expansion of the guest house within the buildable area within this application. Therefore, staff defers to the comprehensively planned area plan as a guide for the suitability of future development and does not believe there are exceptional topographic conditions precluding development on the subject parcel.
- 3. <u>Exceptional Situation</u> Staff does not identify any other extraordinary or exceptional situation requiring a variance. The legal non-conforming placement of the house does not preclude the applicant from living in and using their property within the bounds of the development code. Failure to grant a variance in this case will not result in the destruction of the economic value of the property right in its totality nor interfere with the investment backed expectations for the use of the house.

<u>Special Privileges</u> - The structures located on this property are legal non-conforming structures built prior to the 1993 adoption of the current development code. The proposed expansion of the main residence will total 137sf entirely within the existing front yard setback.

Per WCC 110.904.30(a).1, a legal non-conforming structure is not allowed to be expanded by more than 10%. The proposed 137sf expansion exceeds 10% of the 864sf (86.4sf) legal nonconforming main residence. Moreover, this does not include a 37sf proposed expansion (WBLD20-104356) that conforms with the required LDU setbacks. If this was included, the maximum remaining expansion of the main residence would be 49.4sf. The proposed 137sf expansion of the main residence and

51 sf expansion of the guest house are not in conformance with the 10% expansions permissible under 110.904.30(a)1.

Moreover, WCC 110.904.30(b) states:

<u>Adding New Uses or Structures.</u> When a nonconforming **structure** exists on any lot, no new use or structure shall be established or built on such land unless the lot area, dimensions and yards provided for each existing and proposed use or structure conform to the requirements of this Development Code for the regulatory zone in which the lot is located.

This requires that any new structure must be in conformance with the existing development code. WCC 110.902.10 defines structure as:

"Structure" means a walled and roofed building or manufactured home, including a gas or liquid storage tank that is primarily above ground. "Structure" does not include a tent, trailer or vehicle.

The proposed addition necessitates adding several walls and extending the roof of the existing main residence, making it an addition to the existing structure. This requires that any addition be constructed within the requirements of the development code, as outlined in Article 406, above.

Therefore, staff believes that granting this variance will constitute a grant of special privileges inconsistent with the limitations upon other properties in the vicinity and the identical regulatory zone which contain both legal and legal non-conforming structures.

Incline Village/Crystal Bay Citizen Advisory Board (IVCAB)

The proposed project was presented by the applicant's representative at the regularly scheduled citizen advisory board meeting on February 1. The CAB voted unanimously in favor of the proposed application.

Reviewing Agencies

The following agencies/individuals received a copy of the project application for review and evaluation.

Agency	Sent to Review	Responded	Provided Conditions or Comment	Contact
Washoe County Building & Safety				Dan Holly, Plans Examiner Supervisor dholly@washoecounty.us
Washoe County Parks & Open Spaces	\boxtimes	\boxtimes		
Washoe County Engineering	\boxtimes	\boxtimes	\boxtimes	Leo Vesely, PE lvesely@washoecounty.us
WCHD – Environment Health	\boxtimes			
RTC Washoe	\boxtimes			
Washoe Storey Conservation District	\boxtimes			
IVGID	\boxtimes			
North Lake Tahoe FPD	\boxtimes	\boxtimes		
Tahoe Regional Planning Agency	\boxtimes			

All conditions required by the contacted agencies can be found in Exhibit A, Conditions of Approval.

Staff Comment on Required Findings

Washoe County Development Code Section 110.804.25, Article 804, *Variances*, requires that all of the following findings be made to the satisfaction of the Washoe County Board of Adjustment before granting approval of the request. Staff has completed an analysis of the variance application and has determined that the proposal is not in compliance with the required findings as follows.

1. <u>Special Circumstances</u>. Because of the special circumstances applicable to the property, including exceptional narrowness, shallowness or shape of the specific piece of property; exceptional topographic conditions; extraordinary and exceptional situation or condition of the property and/or location of surroundings; the strict application of the regulation results in exceptional and undue hardships upon the owner of the property.

<u>Staff Comment:</u> Staff **cannot** make the finding that there are special circumstances warranting a variance. There is adequate space to build within the legally required setbacks and the lot appears to be suitable for development regardless of the terrain. Staff provided a detailed analysis of these circumstances in Article 804, above.

2. <u>No Detriment.</u> The relief will not create a substantial detriment to the public good, substantially impair affected natural resources or impair the intent and purpose of the Development Code or applicable policies under which the variance is granted.

<u>Staff Comment</u>: Engineering staff provided conditions limiting county liability for damages which might arise out of normal snow removal operations. Building staff provided conditions of approval requiring meeting the 2018 IRC based upon location and potentially limiting the number of openings. These mitigating conditions can be found in Exhibit A, Conditions of Approval.

3. <u>No Special Privileges.</u> The granting of the variance will not constitute a grant of special privileges inconsistent with the limitations upon other properties in the vicinity and the identical regulatory zone in which the property is situated.

<u>Staff Comment:</u> Staff **cannot** make the finding that there are no special privileges. Granting this variance would be in contravention to WCC 110.904.30(b) and the proposed expansion as outlined in this application would exceed the 10% expansion in contravention to WCC 110.904.30(a)1. Staff provided a detailed analysis of this issue in Article 804, above.

4. <u>Use Authorized.</u> The variance will not authorize a use or activity which is not otherwise expressly authorized by the regulation governing the parcel of property.

<u>Staff Comment</u>: The proposed use of a residential addition is allowed in the Low Density Suburban regulatory zone.

5. <u>Effect on a Military Installation.</u> Issuance of the permit will not have a detrimental effect on the location, purpose or mission of the military installation.

<u>Staff Comment:</u> There are no military installations within the noticing area. This variance would not have an impact on military installations.

Recommendation

After a thorough analysis and review, Variance Case Number WPVAR20-0008 is being recommended for denial. Staff offers the following motion for the Board's consideration.

<u>Motion</u>

I move that, after giving reasoned consideration to the information contained in the staff report and information received during the public hearing, the Washoe County Board of Adjustment **deny** Variance Case Number WPVAR20-0008 for Heath and Amanda Rushing, having been **unable** to make all five required findings in accordance with Washoe County Development Code Section 110.804.25:

- <u>Special Circumstances</u>. Because of the special circumstances applicable to the property, including exceptional narrowness, shallowness or shape of the specific piece of property; exceptional topographic conditions; extraordinary and exceptional situation or condition of the property and/or location of surroundings; the strict application of the regulation results in exceptional and undue hardships upon the owner of the property;
- 2. <u>No Detriment.</u> The relief will not create a substantial detriment to the public good, substantially impair affected natural resources or impair the intent and purpose of the Development Code or applicable policies under which the variance is granted;
- 3. <u>No Special Privileges.</u> The granting of the variance will not constitute a grant of special privileges inconsistent with the limitations upon other properties in the vicinity and the identical regulatory zone in which the property is situated;
- 4. <u>Use Authorized.</u> The variance will not authorize a use or activity which is not otherwise expressly authorized by the regulation governing the parcel of property;
- 5. <u>Effect on a Military Installation</u>. Issuance of the permit will not have a detrimental effect on the location, purpose or mission of the military installation.

Appeal Process

Board of Adjustment action will be effective 10 calendar days after the written decision is filed with the Secretary to the Board of Adjustment and mailed to the applicant, unless the action is appealed to the Washoe County Board of County Commissioners, in which case the outcome of the appeal shall be determined by the Washoe County Board of County Commissioners. Any appeal must be filed in writing with the Planning and Building Division within 10 calendar days from the date the written decision is filed with the Secretary to the Board of Adjustment mailed to the applicant.

Owner:	Heath and Amanda Rushing 125 Roger Stone Rd. Madisonville, LA 70447	
Representatives:	GilanFarr Architecture PO BOX 446	

Crystal Bay, NV 89402



WASHOE COUNTY COMMUNITY SERVICES DEPARTMENT Engineering and Capital Projects

1001 EAST 9TH STREET PO BOX 11130 RENO, NEVADA 89520-0027 PHONE (775) 328-3600 FAX (775) 328.3699

- Date: January 27, 2020
- To: Dan Cahalane, Planner, Planning and Building Division
- From: Leo Vesely, P.E., Engineering and Capitol Projects Division
- Re: Variance Case **WPVAR20-0008 Rushing Front Setback Variance** APN 123-031-04

GENERAL PROJECT DISCUSSION

Washoe County Engineering and Capital Project staff has reviewed the above referenced application. The application is for a variance to reduce the front yard building setback from 15 feet to 1 foot. The Engineering and Capital Projects Division recommends approval with the following comments and conditions of approval which supplement applicable County Code and are based upon our review of the application prepared by GilanFarr Architecture. The County Engineer shall determine compliance with all the following conditions of approval.

For questions related to sections below, please see the contact name provided.

GENERAL EGINEEERING CONDITIONS

Contact Information: Leo Vesely, P.E. (775) 328-2041

1. Provide a hold-harmless agreement, that holds harmless the County for damage to said Owners' property which might arise out of normal snow removal operations by reason of any structures being constructed closer than fifteen (15) feet to the property line, to the satisfaction of the District Attorney and the Engineering Division.

DRAINAGE (COUNTY CODE 110.416, 110.420, and 110.421)

Contact Information: Leo Vesely, P.E. (775) 328-2041

There are no Drainage related comments.

TRAFFIC AND ROADWAY (COUNTY CODE 110.436) Contact Information: Mitchell Fink (775) 328-2050

There are no Traffic related comments.

UTILITIES (County Code 422 & Sewer Ordinance) Contact Information: Tim Simpson, P.E. (775) 954-4648

There are no utility related conditions of approval.





WWW WASHOFCOUNTY US



From:	Holly, Dan
To:	Cahalane, Daniel
Subject:	WAVAR 20-0008 (Rushing)
Date:	Tuesday, January 26, 2021 11:06:45 AM
Attachments:	image001.png
	image002.png
	image003.png
	image004.png
	image005.png

Good Morning Dan: I have reviewed the above referenced variance and have the following comments: 1. Depending on the final location of the proposed project all walls located within 5 feet of the property line will be required to meet the requirements of the 2018 IRC based upon location and may have limitations on the amount of allowable openings. Thank You



Please tell us how we did by taking a quick <u>survey</u> Dan Holly Plans Examiner Supervisor, Planning and Building Division |Community Services Department <u>dholly@washoecounty.us</u> | Office: (775) 328-2027 1001 E. Ninth St., Bldg. A, Reno, NV 89512

0 C () 🕀

OFFICIAL NOTICE OF PUBLIC HEARING

DATE: February 19, 2021

You are hereby notified that the **Washoe County Board of Adjustment** will conduct a public hearing at the following time and location:

1:30 p.m., Thursday, March 4, 2021 Washoe County Commission Chambers 1001 East Ninth Street, Building A, Reno, NV 89512

Variance Case Number WPVAR20-0008 (Rushing) – For possible action, hearing, and discussion to approve a variance for to modify the front yard setback from 15ft to 1ft.

Applicant: GilanFarr Architecture Property Owner: • Heath and Amanda Rushing Location: 27 Somers Loop, Crystal Bay APN: 123-031-04 Parcel Size: 0.102 acres (4,443.12sf) • Master Plan: Suburban Residential **Regulatory Zone:** Low Density Suburban Area Plan: Tahoe Citizen Advisory Board: Incline Village/Crystal Bay • **Development Code:** Authorized in Article 804 Commission District: 1 – Commissioner Hill Staff: Dan Cahalane, Planner Washoe County Community Services Department Planning and Building Division Phone: 775.328.3628 • Email: dcahalane@washoecountv.us

As an owner of property in the vicinity, you are invited to present testimony relative to these matters. Unless and until the Governor issues a Directive or Order requiring a physical location be designated for meetings of public bodies where members of the public are permitted to attend and participate, no members of the public will be allowed in the Washoe County Commission Chambers due to concerns for public safety resulting from the COVID-19 emergency and pursuant to the Governor of Nevada's Declaration of Emergency Directive 006 Section 1 which suspends the requirement in NRS 241.023(1)(b) that there be a physical location designated for meetings of public bodies where members of the public are permitted to attend and participate. This meeting will be held by teleconference only. The meeting will be televised live and replayed on Washoe Channel at: https://www.washoecounty.us/mgrsoff/Communications/wctv-live.php YouTube and. also. on https://www.youtube.com/user/WashoeCountyTV. As required by the Governor's Declaration of Emergency Directive 006 Section 2, members of the public may submit live public comment or testimony during the hearing following this item bv logging into the ZOOM webinar by accessing the on link: https://us02web.zoom.us/j/83265358813 As an alternative to this link, you can join the ZOOM meeting by typing zoom.us in your computer browser, clicking "Join a Meeting" on the ZOOM website, and entering this Meeting ID: 83265358813. NOTE: This option will require a computer with audio and video capabilities. Additionally. public comment or testimony can be submitted via email to washoe311@washoecounty.us or by leaving a voice message at: (775) 954-4664. Voice messages received will either be broadcast into the Commission Chamber during the meeting or transcribed for entry into the record. The County will make reasonable efforts to include all comments received for public comment by email and voicemail into the record. Please try to provide email or voicemail comments or testimony by 4:00 p.m. on March 3, 2021. Comments or testimony are limited to 3 minutes per person.

If the Governor has issued a Directive or Order requiring a physical location be designated for meetings of public bodies where members of the public are permitted to attend and participate and if this Directive or Order is in effect on March 3, 2021, then public comment and testimony will be handled under standard procedures for

people to appear at the location of the meeting and speak in accordance with the meeting agenda. In such case, comments will also be limited to 3 minutes per person.

To access additional information about this item, please visit our website at www.washoecounty.us/csd/planning_and_development/, choose **Boards and Commissions**, then **Board of Adjustment**, click on **2021** and choose the meeting date. A staff report related to this public hearing will be posted on Monday, three days prior to the meeting.

Washoe County Development Application

Your entire application is a public record. If you have a concern about releasing personal information, please contact Planning and Building staff at 775.328.6100.

Project Information

Staff Assigned Case No.: _

Project Name: 27 Somers Loop

Project Remodel of single story wood framed building with loft. Description:

Project Address:27 Somers Loop, Crystal Bay NV 89402

Project Area (acres or square feet): 530 sq ft

Project Location (with point of reference to major cross streets AND area locator):

27 Somers Loop, Crystal Bay, NV 89402 / closest cross street is Somers Drive.

Assessor's Parcel No.(s):	Parcel Acreage:	Assessor's Parcel No.(s):	Parcel Acreage:
123-031-04	.102		

Indicate any previous Washoe County approvals associated with this application: Case No.(s).

Applicant Information (attach additional sheets if necessary)

Property Owner:		Professional Consultant:		
Name: Heath & Amanda Ru	ushing	Name: GilanFarr Architectu	Name: GilanFarr Architecture	
Address: 125 Roger Stone F	٦d	Address:PO Box 446		
Madisonville, LA	Zip: 70447	Crystal Bay, NV	Zip: 89402	
Phone: 601.876.7659	Fax:	Phone: 775.831.8001	Fax:	
Email:heath@newnr.com		Email:phil@gilanfarrarchite	cts.com	
Cell:	Other:	Cell:	Other:	
Contact Person: Heath Rush	ning	Contact Person: Phil GilanF	arr	
Applicant/Developer:		Other Persons to be Cont	acted:	
Name: GilanFarr Architectur	е	Name:		
Address:PO Box 446		Address:		
Crystal Bay, NV	Zip: 89402		Zip:	
Phone: 775.831.8001	Fax:	Phone:	Fax:	
Email:aleks@gilanfarrarchit	ecture.com	Email:		
Cell: 925.557.8780	Other:	Cell:	Other:	
Contact Person: Aleks Soto		Contact Person:		
	For Off	fice Use Only	-	
Date Received:	Initial:	Planning Area:		
County Commission District	:	Master Plan Designation(s):		
CAB(s):		Regulatory Zoning(s):		

Variance Application Supplemental Information

(All required information may be separately attached)

1. What provisions of the Development Code (e.g. front yard setback, height, etc.) must be waived or varied to permit your request?

Front & Rear Setback

You must answer the following questions in detail. Failure to provide complete and accurate information will result in denial of the application.

2. What are the topographic conditions, extraordinary or exceptional circumstances, shape of the property or location of surroundings that are unique to your property and, therefore, prevent you from complying with the Development Code requirements?

The size of the lot with standard setbacks does not allow for any modification to the front of the main house or the existing guest house.

3. What steps will be taken to prevent substantial negative impacts (e.g. blocking views, reducing privacy, decreasing pedestrian or traffic safety, etc.) to other properties or uses in the area?

Additions are kept small and at or below the height of the existing house or guest house.

4. How will this variance enhance the scenic or environmental character of the neighborhood (e.g. eliminate encroachment onto slopes or wetlands, provide enclosed parking, eliminate clutter in view of neighbors, etc.)?

Will provide an updated front of the house improving the curb appeal. Update will also remove a portion of deck that is beyond the extent of the property line.

5. What enjoyment or use of your property would be denied to you that is common to other properties in your neighborhood?

The ability to improve the existing house function and utilizing the allowable coverage.

6. Are there any restrictive covenants, recorded conditions or deed restrictions (CC&Rs) that apply to the area subject to the variance request?

Yes	No	If yes, please attach a copy.

7. How is your current water provided?

East Stateline Point Watershed / MUNICIPAL

8. How is your current sewer provided?

Property Owner Affidavit

Applicant Name: GilanFarr Architecture

The receipt of this application at the time of submittal does not guarantee the application complies with all requirements of the Washoe County Development Code, the Washoe County Master Plan or the applicable area plan, the applicable regulatory zoning, or that the application is deemed complete and will be processed.

Louisivana	
STATE OF NEVADA)	
COUNTY OF WASHOE)	
COUNTY OF WASHOE)	1 0
HEATH	A. RUSHING

(please print name)

being duly sworn, depose and say that I am the owner* of the property or properties involved in this application as listed below and that the foregoing statements and answers herein contained and the information herewith submitted are in all respects complete, true, and correct to the best of my knowledge and belief. I understand that no assurance or guarantee can be given by members of Planning and Building.

(A separate Affidavit must be provided by each property owner named in the title report.)

Assessor Parcel Number(s): 123-031-04

	Printed Name HEATH A. RUSHING
	Signed
	Address 27 Somers Loop
	Crystal Bay, NV 89402
Subscribed and sworn to before me this day of <u>loverniser</u>	(Notary Stamp)
	A BRANCHILL
Notary Public in and for said county and state	C C T
My commission expires: Yon Drath	POT SSIONED FOR A
*Owner refers to the following: (Please mark appr	opriate box.)
Owner 🖉	and the second sec
Corporate Officer/Partner (Provide copy of the copy	f record document indicating authority to sign.)

- Power of Attorney (Provide copy of Power of Attorney.)
- Owner Agent (Provide notarized letter from property owner giving legal authority to agent.)
- Property Agent (Provide copy of record document indicating authority to sign.)
- Letter from Government Agency with Stewardship

December 2018

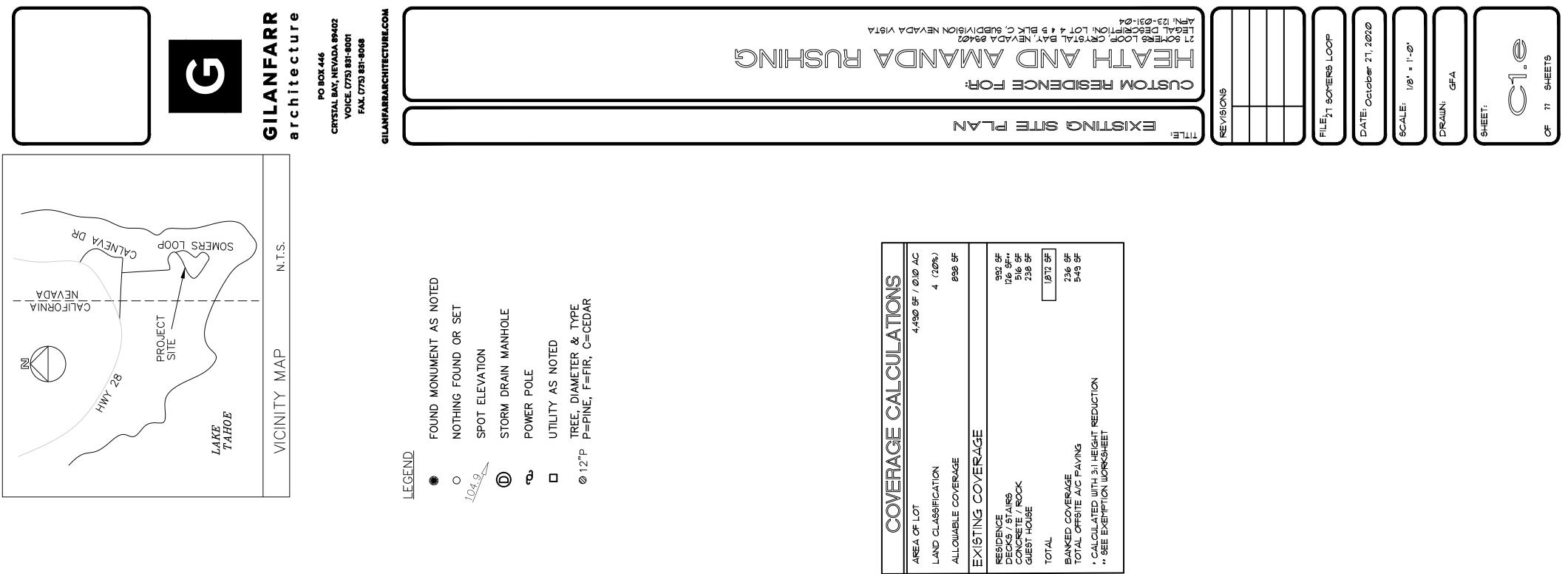
Washee Sounty Treasurer P.O. Box 30035, Romo, NV 85525-5035 pht: (775) 328-2510 fax: (775) 328-2500 Email: tax@washeecounty.0s

Washoe County Treasurer Tammi Davis

Account Detail Disclaimer Back to Account Detail Change of Address Print this Page ALERTS: If your real property taxes are CollectionCart delinquent, the search Items results displayed may Total Collection Cart not reflect the correct amount owing. Please contact our office for the current amount **Pay Online** due. No payment due for this account. For your convenience, online payment is available on this site. E-check payments are **Washoe County Parcel Information** accepted without a fee. Parcel ID Status Last Update However, a service fee does apply for 12303104 Active 11/17/2020 1:40:47 online credit card AM payments. **Current Owner:** SITUS: See Payment RUSHING, HEATH A & AMANDA R 27 SOMERS LOOP Information for details. INCLINE VILLAGE NV PO BOX 1608 CRYSTAL BAY, NV 89402 Pay By Check **Taxing District** Geo CD: 5200 Please make checks payable to: WASHOE COUNTY TREASURER Mailing Address: Tax Bill (Click on desired tax year for due dates and further details) P.O. Box 30039 Reno, NV 89520-3039 Tax Year Net Tax Total Paid Penalty/Fees Interest Balance Due **Overnight Address:** 1001 E. Ninth St., Ste D140 Reno, NV 89512-2845 \$2,215.19 \$2,237.35 \$0.00 \$0.00 \$0.00 2020 \$2,500.43 \$2,500.43 \$0.00 \$0.00 \$0.00 2019 \$2,448.14 \$2,448.14 \$0.00 \$0.00 \$0.00 2018 \$2,397.44 \$2,397.24 \$0.00 \$0.00 \$0.00 2017 **Payment Information** \$2,379.56 \$2,379.56 \$0.00 \$0.00 \$0.00 2016 \$0.00 Total Special Assessment District

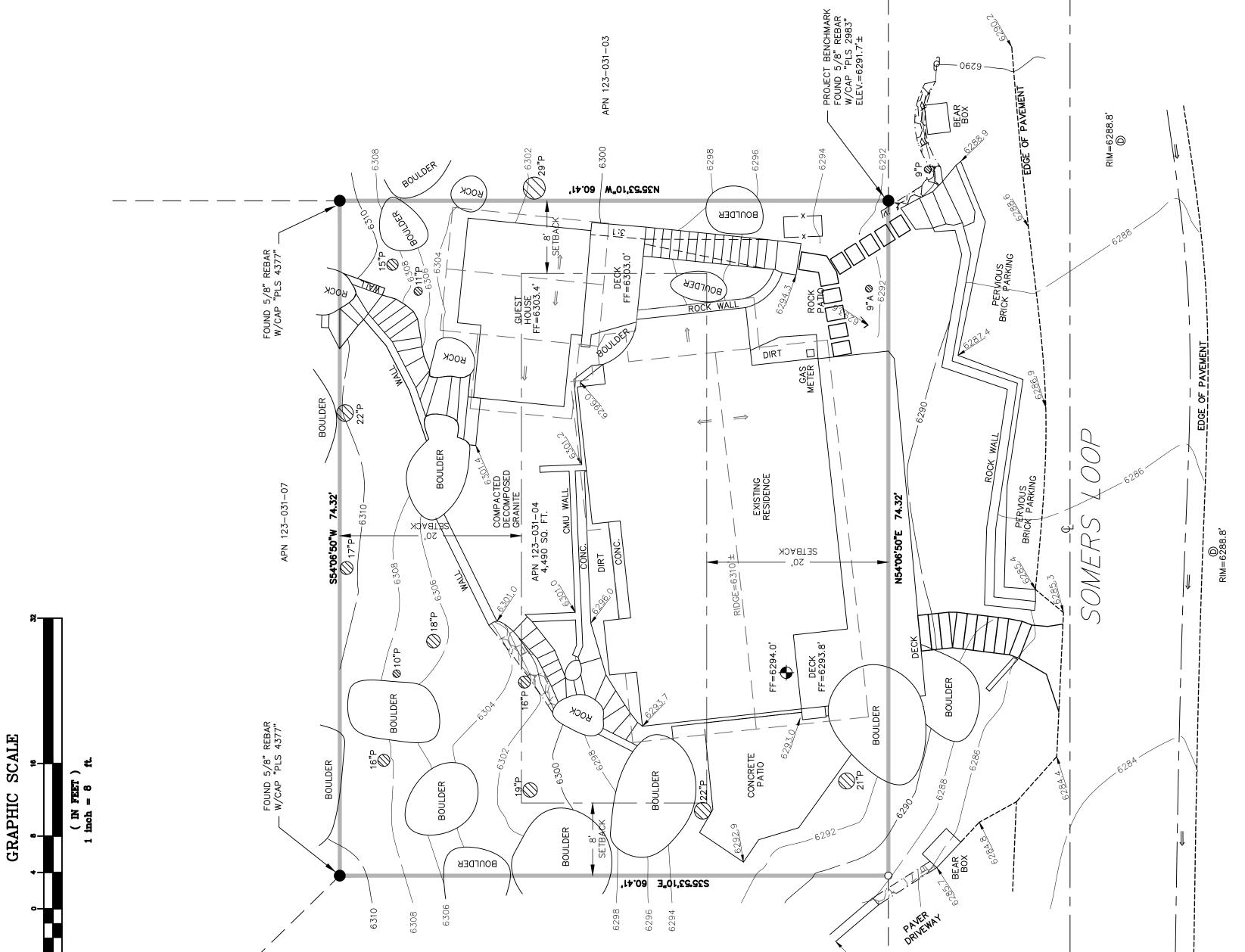
Installment Date Information


Assessment Information



These Drawings remain the property of GilanFarr + Associates, Architecture, A Professional Corporation. Copies of these drawings retained by the client may be utilized only for the parcel for which they were prepared, and are not for the parcel for which they were prepared, and are not for the parcel for which they were prepared and the client may be utilized only for the parcel for which they were prepared, and are not for the parcel for which they were prepared, and are not for the parcel for which they were prepared, and are not for the parcel for which they were prepared and the client may be utilized only for the parcel for which they were prepared, and are not for the parcel for which they were prepared and the client may be utilized only for the parcel for which they were prepared and the client may be utilized only for the parcel for which they were prepared and the client may be utilized only for the parcel for which they were prepared and the client may be utilized only for the parcel for which the parcel for which they were prepared and the client may be utilized only for the parcel for which they were prepared and the client may be utilized only for the parcel for which they are prepared and the client may be utilized only for the parcel for which they are prepared and the client may be utilized only for the parcel for the

WPVAR20-0008 EXHIBIT D







101AL 989 6F 989 6F 526 6F 289 6F 283 6F 2031 6F 11 6F 549 6F 992 5F 126 5F** 516 5F 238 6F 1,812 5F EXISTING NATURAL FEATURES OUTSIDE OF THE BUILDING SITE SHALL BE RETAINED AND INCORPORATED INTO THE SITE DESIGN TO THE GREATEST EXTENT FEASIBLE. THE SITE SHALL BE DESIGNED TO AVOID DISTURBANCE TO ROCK OUTCROPS AND TO MINIMIZE VEGETATION REMOVAL AND MAINTAIN THE NATURAL SLOPE OF THE PROJECT SITE. ALL \$LOPE\$ GREATER THAN 2:1 & ROAD \$IDE DITCHE\$ AND BANK\$ \$HALL BE MECHANICALLY \$TABILIZED WITH EITHER ROCK PROTECTION OR VEGETATION. COVERAGE CALCULATIONS (V) OF LOT 4,490 SF / Ø10 AC 4 (20%) 236 SF 549 SF Ŧ AS THE 75 858 WITHIN THE FIVE-FOOT (5') TO THIRTY-FOOT (30') ZONE, BRUGH FIELDS MUST BE SPACED HORIZONTALLY A MINIMUM DISTANCE EQUAL TO OR GREATER THAN TWICE THE HEIGHT OF THE BRUGH. INDIVIDUAL BRUGH PLANTS CANNOT EXCEED 100-5QUARE FEET (100') IN AREA AND THREE (3') IN HEIGHT. ANY PAR aush and other vegetation ABOVE A HOT WORK OPERATIONS PERMIT IS REQUIRED WHEN OPERATIONS INCLUDE CUTTING, WELDING, THERMIT WELDING, BRAZING, SOLDERING, GRINDING, THERMAL SPRATING, THAWING PIPES, INSTALLATION OF TORCH-APPLIED RO SYSTEMS OR ANY OTHER SIMILAR ACTIVITY, PERMITS SHALL BE OBTAINED THROUGH NLTFPD. Ŭ 'n All residual trees will be limbed to a height of ten-feet (10') Above the ground on the high side. Removal of Lower Branches Should not exceed one-third of the total tree height. If more th One-third of the live crown must be removed to accomplish this climbing, then use the horizontal spacing guidelines listed for Brush under Item & below. CONTRACTOR SHALL INSURE PROPER PLACEMENT OF ADDITION WITHIN THE REQUIRED SETBACKS PER SITE PLAN. AN ENCROACHMENT, STREET CUT AND EXCAVATION PERMIT SHALL BE OBTAINED BY THE CONTRACTOR PRIOR TO STARTING WORK WITHIN COUNT RIGHT-OF-WAY. A REVOCABLE ENCROACHMENT PERMIT 15 REQUIRED FOR IMPROVEMENTS (PAVERS, CONCRETE, LANDSCAPING, WALLS, ETC.) IN THE COUNTY RIGHT-OF-WAY. CONTRACTOR TO VERIFY LOCATIONS & CONNECTIONS OF WATER / SEWER / GAS / ELECTRIC / TELEVISION / TELEPHONE UTILITIES WITH APPROPRIATE SERVICE PROVIDERS PRIOR TO DIGGING. INSTALL ALL UTILITIES IN AN APPROVED TRENCH & IN ACCORDANCE WITH ALL APPLICABLE CODES & ORDINANCES. FINISH GRADE AROUND RESIDENCE SHALL SLOPE AWAY FROM STRUCTURE 5% MIN FOR 10° TYPICAL. ALL BEST MANAGEMENT PRACTICES (BMPs) SHALL BE MAINTAINED IN PERPETUITY TO ENSURE EFFECTIVENESS WHICH MAY REQUIRE BMPs TO BE PERIODICALLY REINSTALLED OR REPLACED. REMOVE TREES AS INDICATED. REMOVE DEAD TREES & BRANCHES PER FOREST MANAGEMENT AND DEFENSIBLE SPACE RECOMMENDATIONS. **ROVED** All Residual Trees will be limbed to achieve a ten-foot (10°) Clearance from any part of the house to the Branches of the Tree. If less than 60% of the live crown would be left after Climbing, the tree should be removed. Topographical information is based on trpa approved site Inspection and letter dated ø5//ø/2ø19 by arnett & A\$\$Ociate3, Job #9-@3-@4 ALL IMPROVEMENTS WITHIN WASHOE CO. RIGHT OR WAY SHALL BE CONSTRUCTED WITH THE LATEST COUNTY CODES AND COUNTY STANDAR SPECIFICATIONS AND DETAILS. BMP contributing surfaces and treatments are labeled in the attached document "BMP areas". PROVED DISPOSAL LOCATION FOR Call underground service alert of northern california and Nevada (800-221-2600) prior to any digging. reas to be revegetated per tre ALL BRUSH, TREES, AND FLAMMABLE MATERIALS MUST BE REMOVED UNDER THE DRIP LINE OF RESIDUAL TREES OR TREE GROUPINGS. WITHIN THE FIVE-FOOT (5') TO THIRTY-FOOT (30') ZONE, TREE CANOPI BE 5PACED AT LEA5T 10-FEET (10') APART. IF TREES ARE GROUPEC ENOUGH TOGETHER AS TO ACT AS ONE UNIT, THEN ALL OTHER REQUIN MUST BE MET. WITHIN THE THIRTY (30') TO ONE-HUNDRED-FOOT (100' STANDS OF LARGE TREES DO NOT HAVE TO BE REMOVED 50 LONG VEGETATION UNDERVEATH THEM 16 REMOVED. PLEASE SEE 5PACING GUIDELINES BELOW FOR STEEPER 5LOPES. FOR SLOPING PROPERTIES, USE THE FOLLOWING STANDARDS FOR THE REQUIREMENTS: WITHIN FIVE-FEET (5') OF THE FOUNDATION OR SUPPORT POSTS OF A OF THE STRUCTURE OR AN OUTBUILDING, REMOVE ALL FLAMMABLE VEGETATION AND MATERIALS. Ô TEMPORARY AND PERMANENT BMP8 MAY BE FIELD FIT BY THE ENVIRONMENTAL COMPLIANCE INSPECTOR WHERE APPROPRIATE. 9PACING 10-FEET BETWEEN EDGES OF CROWNS 20-FEET BETWEEN EDGES OF CROWNS 30-FEET BETWEEN EDGES OF CROWNS ALL EXTERIOR LIGHTING TO BE DARK 9KY COMPLIANT AND API TRPA PRIOR TO USE ON PROJECT. UCTIONS 0 SF 0 SF 0 SF DEFENSIBLE SPACE NOTES **∃**9 ETI Ø CY NUMBER OF TREES Ø CY FOR REMOVAL 1129 GF 119 GF 526 GF 289 GF ALL DEAD VEGETATION, INCLUDING TREES, BR MUST BE REMOVED. ዋ REDUCTION 2,210 CONTRACTOR SHALL UTILIZE AN AF MATERIAL EXPORTED FROM SITE. TOTAL PROPOSED COVERAGE TOTAL PROPOSED COVERAGE * CALCULATED WITH 3:1 HEIGHT ** SEE EXCEPTION WORKSHEET EXISTING COVERAGE Ĥ RESIDENCE DECKS / 51AIRS CONCRETE / ROCK / 5PA GUEST HOUSE RESIDENCE DECK6 / 51AIR5 CONCRETE / ROCK / 5PA GUEST HOUSE SITE NOTES ALL BARREN AND DISTUR STANDARDS. BANKED COVERAGE TOTAL OFFSITE COVER AND CLASSIFICATION BANKED COVERAGE 101AL OFF91TE COVER <u>6LOPE</u> <u>0 - 20%</u> 20 - 40% ABV 40% Б ŝ **VREA** E G Ó. 3 ы. 4 r, 2Ø. <u>_`</u> <u>Ø</u> <u>ø</u> Ë <u>છ</u>ં 12 ച ų. Ġ. Ø ŝ 4 Ļ, റ ≓ <u>...</u> 3



Trese Drawinge remain the property of GilanFarr + Associates, Architecture, A Professional Corporation other project.

WPVAR20-0008 EXHIBIT D

Щ

CEILINGS

ALL

REMOVED CONTRACTIONS

NEW COVERAGE

EXISTING COVERAGE

SITE LEGEND

2 TIMES THE HEIGHT OF RESIDUAL BRUSH 4 TIMES THE HEIGHT OF RESIDUAL BRUSH 6 TIMES THE HEIGHT OF RESIDUAL BRUSH

0 - 20% 20 - 40% ABV 40%

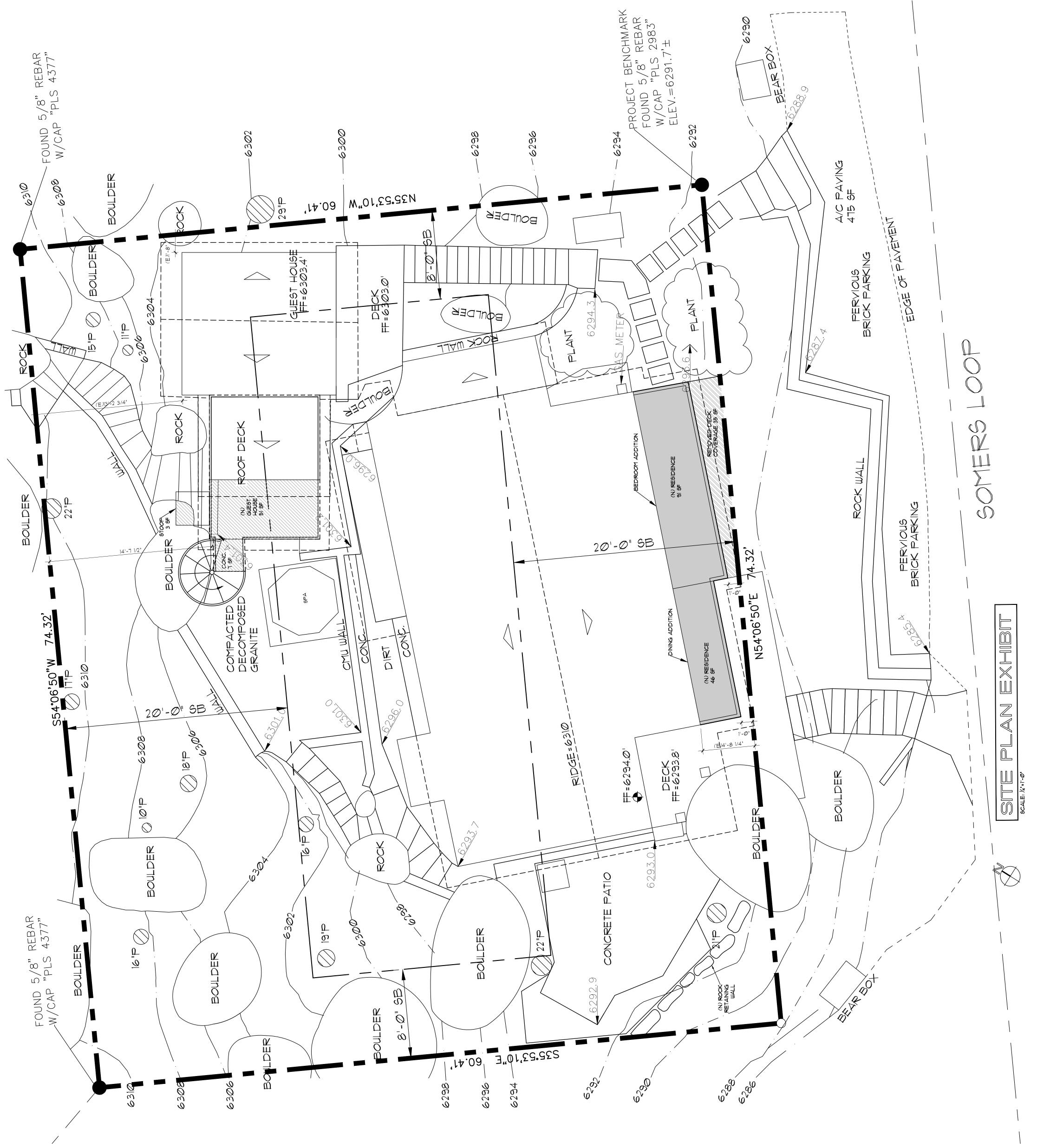
BRUSH

6290

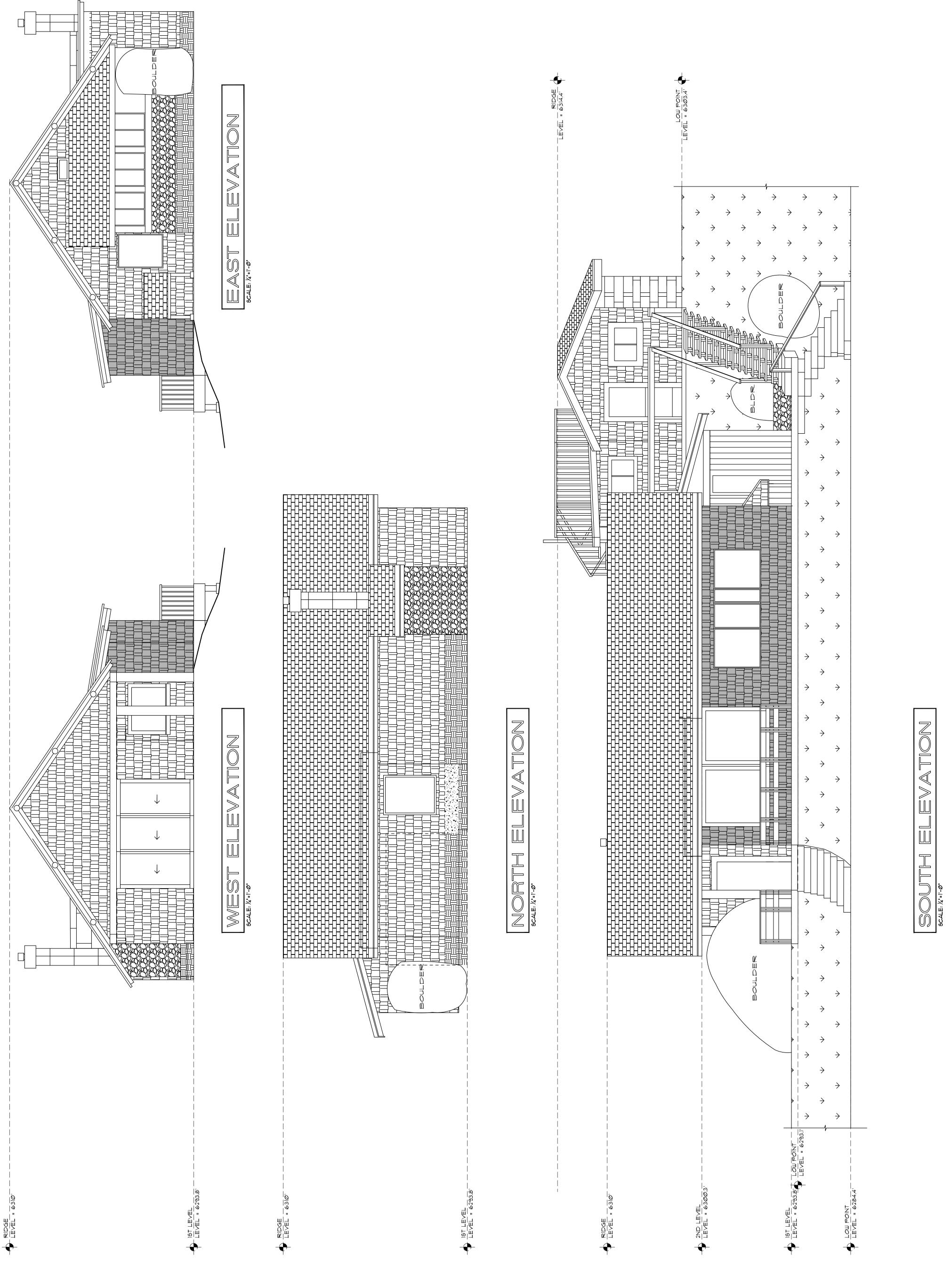
XOA XOA

BEAR BY

10

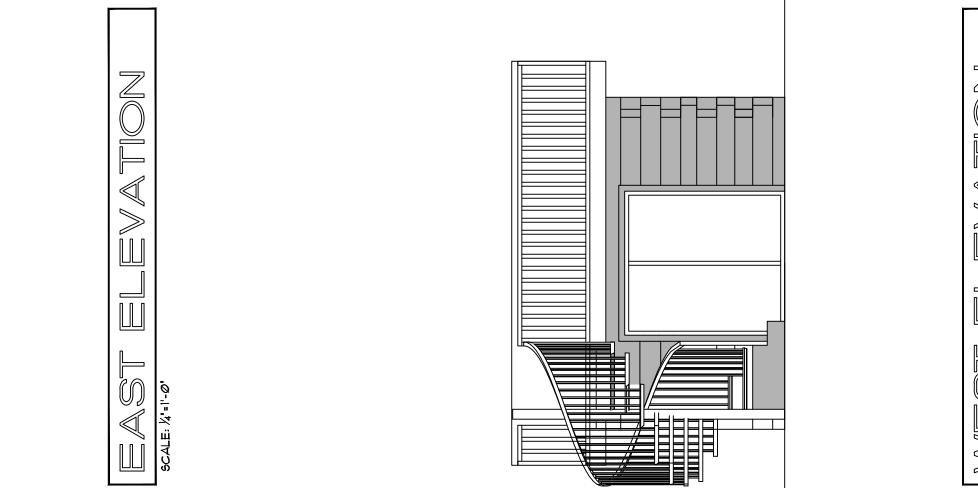


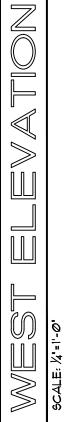


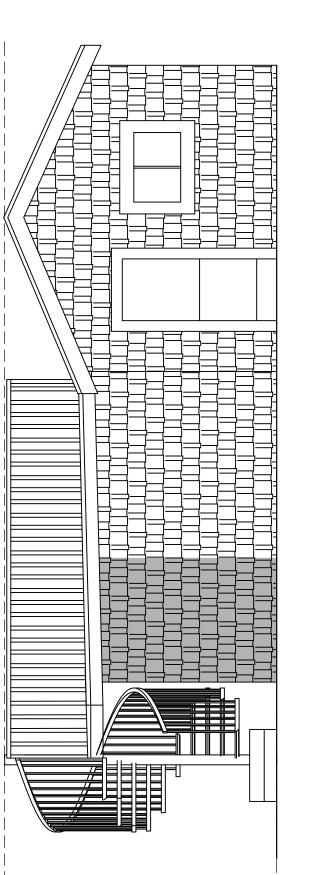


C:/Users/bscot/Documents/Projects/S7 Somers Loop/27 Somers Loop - Architectural Drawings_20102.dwg Oct 29, 2020 - 8:12pm

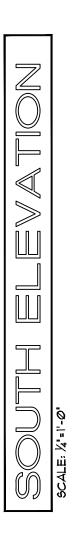


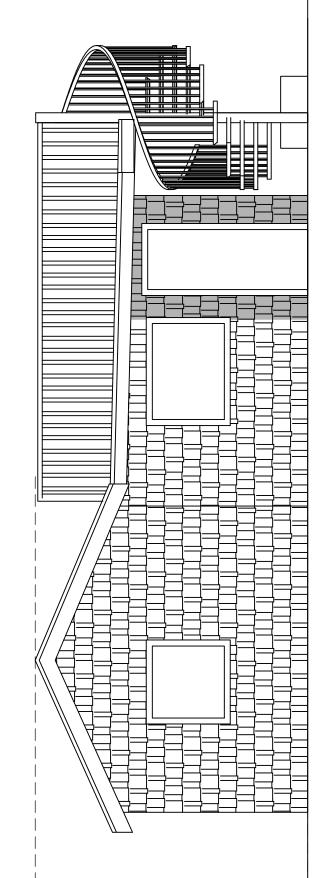






 \dashv \vdash \dashv





Ĵ >Π ∆L E. ပ္တ

14"=1'-@"

C:/Users/bscot/Documents/Projects/27 Somers Loop/27 Somers Loop - Architectural Drawings_201027.dwg Oct 29, 2020 - 8:05pm

LOW POINT LEVEL = 6303.4 RIDGE LEVEL = 6314.

RIDGE LEVEL = 6314.4'

LEVEL = 6303.